

California's Water Year 2017 - From Drought to Record Wet

Jeanine Jones, California Department of Water Resources

Water Year 2017 – When it Rains, it Pours

- Running 3 simultaneous emergencies at CDWR this winter – drought, flood, Oroville Dam spillway
- Reaching key initial milestone in Sustainable Groundwater Management Act (SGMA) implementation
- California Water Fix key milestones, in coordination with California EcoRestore

Where We've Been Prior to Water Year 2017

- 2007 dry
- 2008 dry
- 2009 dry
- 2010 normal
- 2011 wet

- 2012 dry
- 2013 dry
- 2014 dry
- 2015 dry
- 2016 dry to normal, location-specific





2012-16 Drought – State Response Actions

- May 2013 Executive Order on water transfers
- Dec 2013 formation of Governor's Drought Task Force
- Jan 2014 Governor's emergency proclamation
- March 2014 drought relief legislation
- April 2014 proclamation of continued state of emergency
- Sep 2014 Executive Order for emergency drinking water assistance
- Dec 2014 Executive Order continuing CEQA waiver for specified actions
- March 2015 drought relief legislation
- April 2015 Executive Order
- October 2015 emergency proclamation on tree mortality
- November 2015 Executive Order, continuing conservation/small water systems
- May 2016 Executive Order, conservation requirements
- April 2017 Executive Order, ending statewide drought emergency & calling for continued response to lingering impacts

Driest 4 Consecutive Water Years Based on Statewide Precipitation

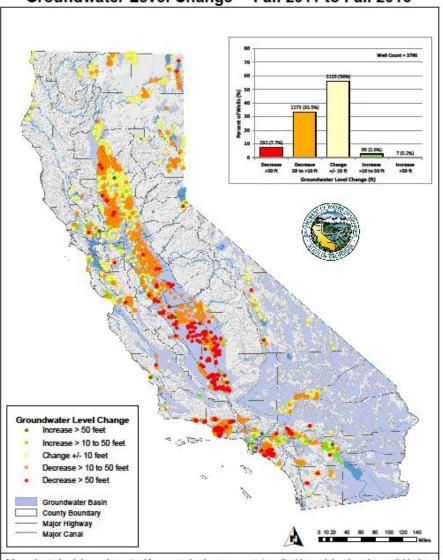
Year	4-Year Total, inches
2012-2015	62.2
1917-1920	63.1
1923-1926	63.3
1928-1931	64.5
1931-1934	65.1
1921-1924	65.7
1922-1925	65.9
1918-1921	66.8
1929-1932	67.3
1987-1990	67.3
1930-1933	68.0

WRCC data

USGS Computed CA WY Runoff Dozen Driest years -- (rank out of 115)

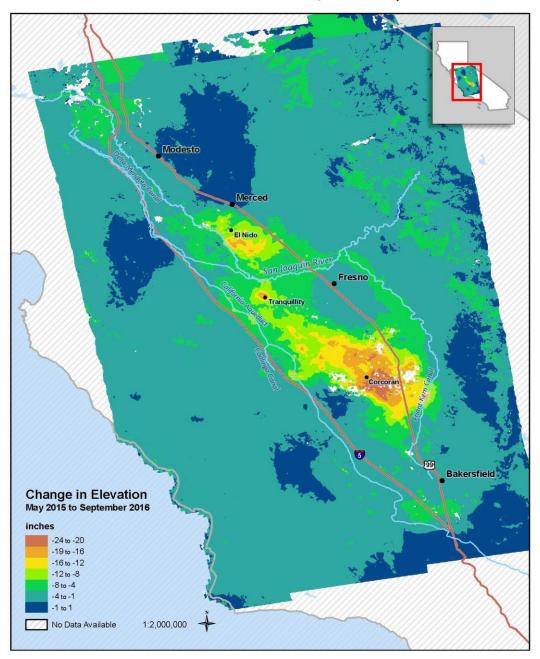
1. 1977	115 th	7. 1990	109 th
2. 1931	114 th	8. 2015	108th
3. 1924	113 th	9. 2001	107 th
4. 2014	112 th	10. 1934	106 th
5. 1991	111 th	11. 1992	105 th
6. 1994	110 th	12. 1976	104 th

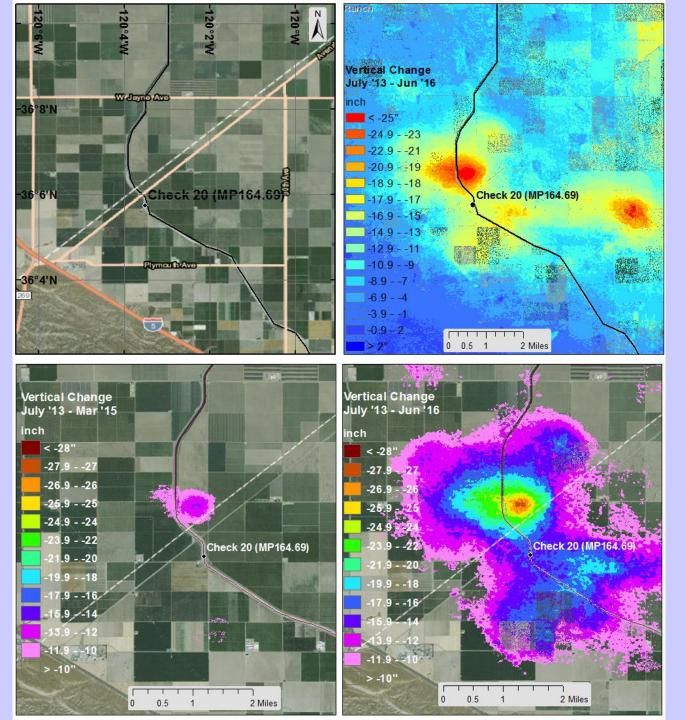
Groundwater Level Change* - Fall 2011 to Fall 2016



*Groundwater level change determined from water level measurements in wells. Map and chart based on available data from the DWR Water Data Library as of 2/16/2017. Document Name: DROUGHT_DOTMAP_F1611_50ft.mxd. Updated: 3/2/2017. Data subject to change without notice.

San Joaquin Valley Land Subsidence, May 2015 – September 2016 InSAR Data from Sentinel Satellite Mission, Processed by NASA JPL





NASA JPL


California State Water Resources Control Board Drinking Water Drought Funding Water Boards October 11, 2016 Modoc Hardwick Water System Ali Mutual WC #1 Madera MD 60 - Dillon Estates #1 Cantua Creek CSA 32 Ali Mutual WC #2 Madera MD 60 - Dillon Estates #2 Central High School Cathey's Valley School Alview-Dairyland USD Madera MD #85 - Valeta Lake Shore - MD-6 Reeds Creek School Big Bend MHP Madera SA #14 - Chuk Chanse El Porvernir CSA 30 Kings County for the Hardwick WS Paskenta CSD McClure Boat Club Marina View Heights - MD-7 Jamestown/Quartz Hill/ Stent Area (1) City of Farmersville Ophir Gardens City of Livingston Adkins Rentals Water System City of Hanford Paskenta CSD Valley Teen Ranch (3) Plainsburg Elementary School (2) City of Montague Plainsburg Elementary School Hillview WC - Oakhurst/Sierra Lakes Madera Maint, Dist, 8A North Fork City of Porterville Seville WC Hillview WC - Raymond Kettleman City CSD Mammoth Pool MHP (2000589) Springville PUD Hillview WC - Raymond (2) Okieville Highland Acres MWC 54 13 77 County of Madera Cal Forestry and Fire Protection Monson Linns Valley School District Cypress Canyon Tulare County CWS - Visalia East Porterville Hardwick-Water System County of Colusa (1) Tuolumne UD 5510001 #1 Perry Colony & West Church Avenue Jamestown County of Colusa (2) Tuolumne UD 5510001 #2 1D Davis Joint Unified School District Plainsburg Eagle's Nest Resort Tuolumne UD 5510013 #1 Madera Co. MD-24 Teaford Meadows El Porvernir Tuolumne UD 5510013 #2 Elk Creek CSD RCAC (Arvin) Peak to Peak Mountain Charter School Tuolumne UD 5510013 #3 FCWWD #40/Shaver Springs Rio Bravo-Greenly Union School Lemon Cove Emergency Bottled Water Lake Shasta Pines RV Park Fresno CSA #32 Twain Harte CSD Bonadelle Ranchos MWC Sierra View Elementary School Volta CSD Valley Teen Ranch #1 Potter Valley School District El Dorado Lake Don Pedro CSD #2 Valley Teen Ranch #2 Hardwick Fall River Valley CSD Lake Don Pedro CSD #1 Whispering Pines Apartments Dairyland School Barry Elementary School Antelope Homewood MH Park Lake of the Woods MWC Fountain Trailer Park Cypress Canyon Le Grand CSD London CSD Feather Falls School Saucelito Elementary School POU Reef Unified School District Paskenta CSD (2) Central MWC Golden Valley Unified School Madera MD #33 - Fairmead Lewiston Park MWC Chuk Chanse (CSA-14) Sanger Unified School District Madera MD 43 - Miami Creek Knolls Robbins (Sutter County WWD #1) Oak Run Elementary School Grindstone Indian Rancheria San Francisc Madera County MD-36 Eastin Arcola WS County of Tulare (Seville) Lakeside Union School Madera USD (Dixieland Elementary) Sierra View Elementary School II City of San Joaquin Indian Lakes WS Self Help Ent-Monterey Park Tract Colusa Water Works District 1- Grimes San Mate Tulare County Jamestown/Quartz Hill/ Stent Area (2) Sierra Linda Mutual Water Co. Bass Lake Water Company Linns Valley School District Gurnsey Avenue Water System Aldercroft Heights CWD Caspar South SC Mt Taylor MHP Arroyo Center WC Chemeketa Park MWC Redwood Valley CWD Brooktrails Township CSD City of Willits Summit MWC California WSC Clearwater MWC Timber Cove CWD Crescent Bay IC Woodside RV Park Lake Berryessa Resort ID Sherwood Valley Rancheria Lake Canyon MWC Fort Bragg Lake County SA #22 - Mt. Hannah Huckleberry MWC ompico County WD Skylonda MWC Los Madrones MWC Cobb Area County Water District Cambria CSD Village Mobile Home Park San Simeon CSD Carpinteria Valley WD San Bernarding Cedarpines MWC Goleta WD Guatay MBC Inyo County (Tecopa) Santa Barbara Los Angeles Residential CF Shady Lane MH Park-Rancho Garcia Montecito WD Warner Springs Unified School District Santa Barbara WD Self-Help Enterprises for Pond MWC Little Morongo CSA 70 F Guatay MBC (2) Western Water Conservation-Ramona Hacienda Heights CAS Pioneertown CSA 70 W-4 Cloverdale MWC Western Water Con. (Ramona Well 3) Shady Lane Mobilehome Park Inc. Amargosa Conservancy - Tecopa Indio Water Authority **Regional Totals** Inland Coastal Southern **Funding Status** County Area 11 19 Coastal Application Received San Diego 6 0 3 9 Inland Approved For Funding 102 23 14 139 Issued/Executed Agreements Southern 119 24 24 Totals







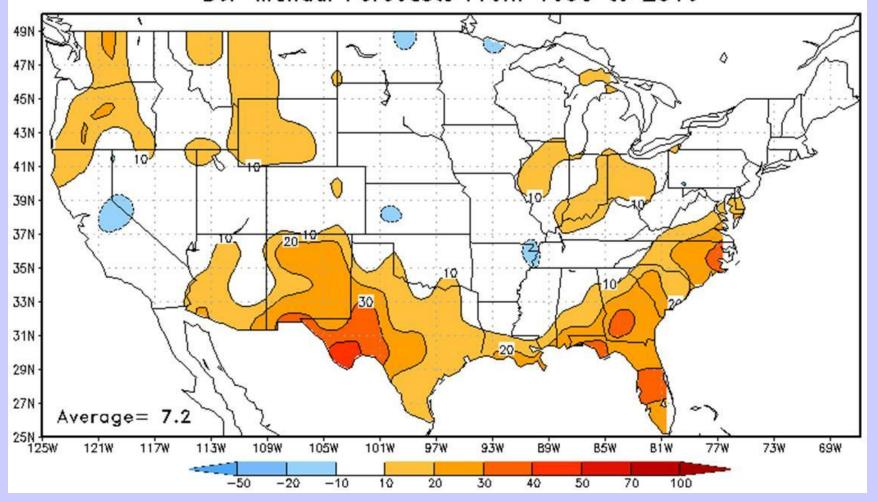
Improving
Sub-Seasonal to Seasonal
Precipitation Forecasting for
Water Management





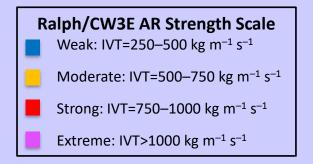
WESTERN
STATES
WATER
COUNCIL

Seasonal (Lead 0.5 Months) Precipitation Heidke Skill Score DJF Manual Forecasts From 1995 to 2016



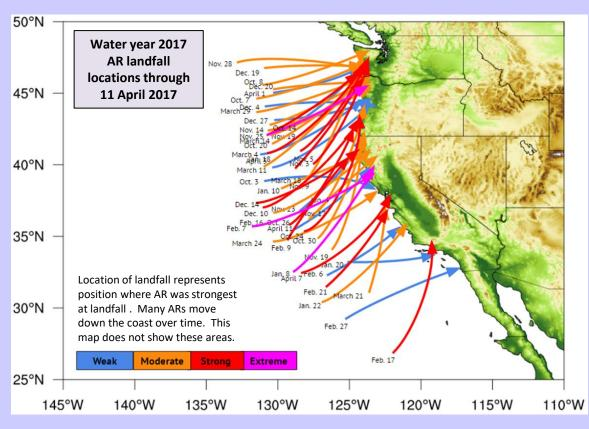
Distribution of Landfalling Atmospheric Rivers on the U.S. West Coast (From 1 Oct 2016 to 12 April 2017)

AR Strength	AR Count*
Weak	12
Moderate	21
Strong	13
Extreme	3

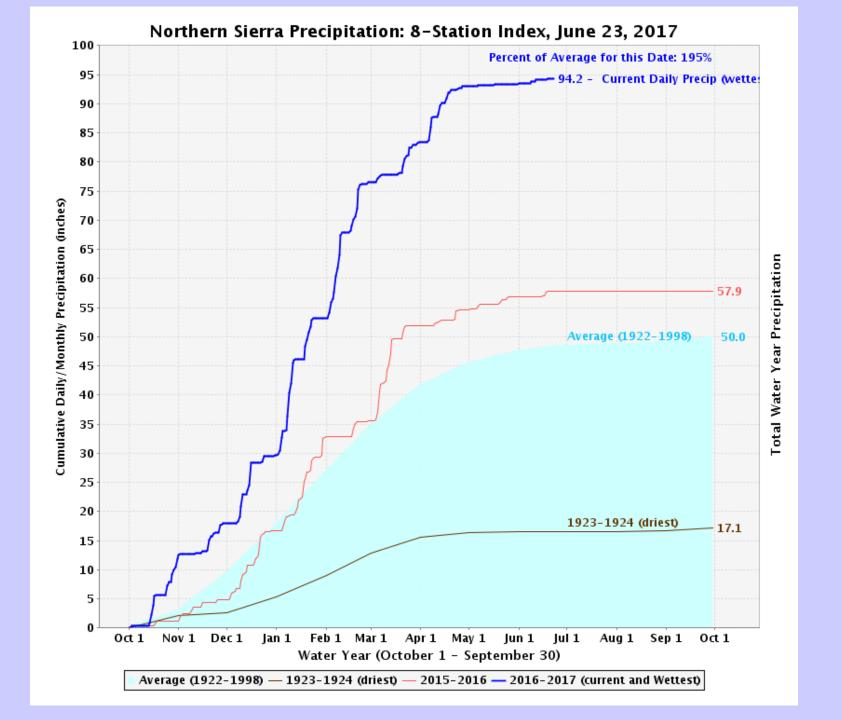


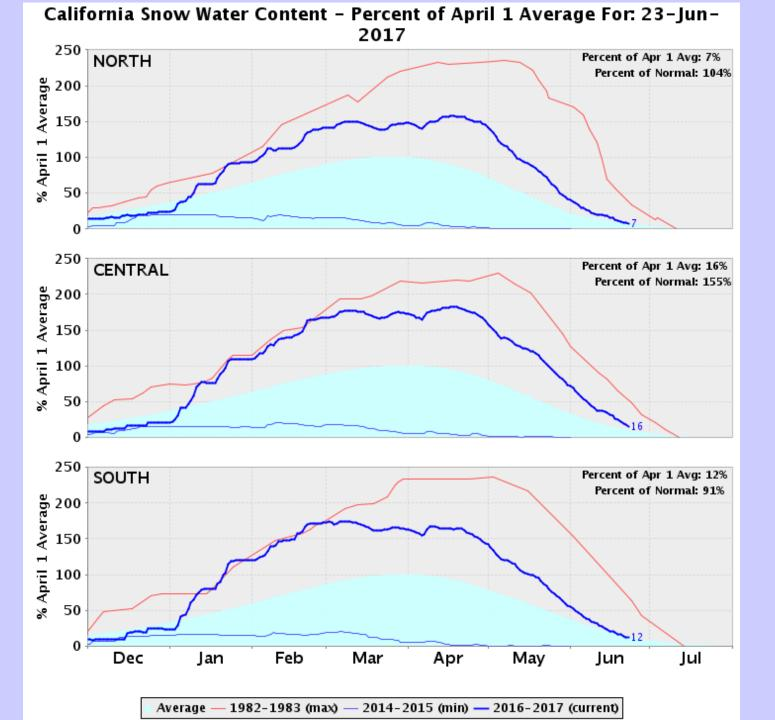
*Radiosondes at Bodega Bay, CA indicated the 10–11 Jan AR was strong (noted as moderate based on GFS analysis data) and 7–8 Feb AR was extreme (noted as strong)

- 49 Atmospheric Rivers have made landfall on the West Coast thus far during the 2017 water year (1 Oct. – 12 April 2017)
- This is much greater than normal
- 1/3 of the landfalling ARs have been "strong" or "extreme"




By F.M. Ralph, B. Kawzenuk, C. Hecht, J. Kalansky







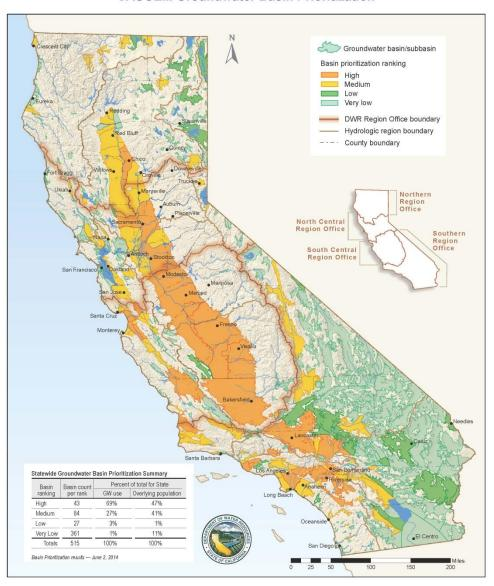




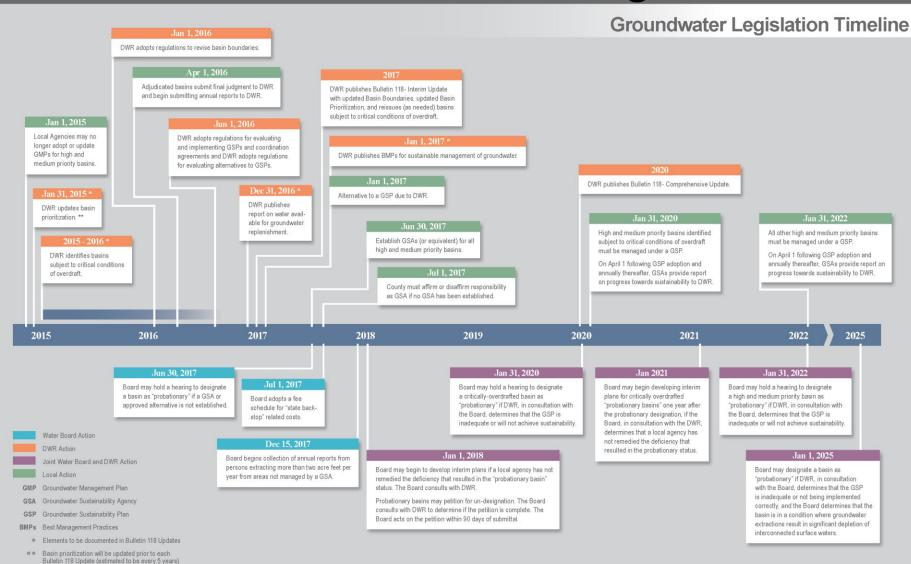
California Groundwater Basins, DWR Bulletin 118



CASGEM Groundwater Basin Prioritization



Sustainable Groundwater Management Act



SGMA Legislative Intent

- To establish minimum management standards
- To provide local groundwater agencies with the authority & necessary technical & financial assistance
- To avoid or minimize subsidence
- To improve data collection
- To increase groundwater storage
- To manage groundwater basins through actions of local governmental agencies while minimizing state intervention

State's Role in Building Regional Capacity

"A central feature of SGMA is the recognition that groundwater management in California is best accomplished locally."

Governor Jerry Brown, September 2014



Statewide Planning (CA Water Plan [B-160], B-118, etc.)

Regional Planning Assistance (Facilitation, GSA/Governance Support)

Technical Assistance

(Statewide Datasets, Analysis, and Tools; Best Management Practices; Water Available for Replenishment Report)

Financial Assistance
(Proposition 1)

Facilitation/Advisory Role

DWR

State Water Board

Evaluation of GSPs

Enforcement

Evaluation/Regulatory Role

SGMA Key Milestone Approaching

- June 30th!
- And July 1st!
- Will hear Sonoma County Water Agency's local perspective on Groundwater Sustainability Agency formation in next talk

